

Image of a trail at Ridgeline Park

#### Virtual Community Meeting #1





January 6, 2022, 5:30 p.m. Meeting is being recorded

## Virtual Meeting Info: Zoom Housekeeping



Participants can join by computer and/or phone: Meeting ID 872 4551 3978



This session is being recorded and will be posted at the conclusion.



Participants will stay muted through presentation.



Comments and questions can be shared throughout the meeting in the chat.



We will have open Q&A time at the end.



"Raise hand" for sharing comments during Q&A session.





### Agenda

- Project Team
- Park Location & History of the Park
- Existing Conditions
- Pause for Clarifying Questions
- Park Types and Long Range Priorities
- Environmental Constraints and Design Considerations
- Project Timeline
- Guided Q&A on PollEverywhere.com
- Next Steps
- Questions and Comments

PollEv.com/austinparks512, or Text AUSTINPARKS512 to 22333 to join





#### Introductions: Meet the Team



Bobby Zaidi (he/him), PARD Community Services Coordinator



Justin Schneider (he/him), PARD Community Engagement Specialist



James Wheeler (he/him), PARD Parks Development, Project Coordinator and Project Contact

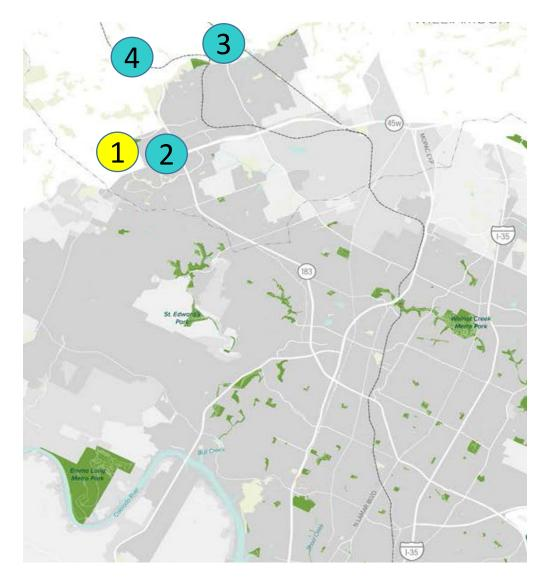
James.Wheeler@austintexas.gov





## **Project Location and Landmarks**

- 1 Ridgeline Neighborhood Park City of Austin
- 2 Lakeline Mall
- Brushy Creek Sports Park Cedar Park
- 4 Cedar Park City Hall

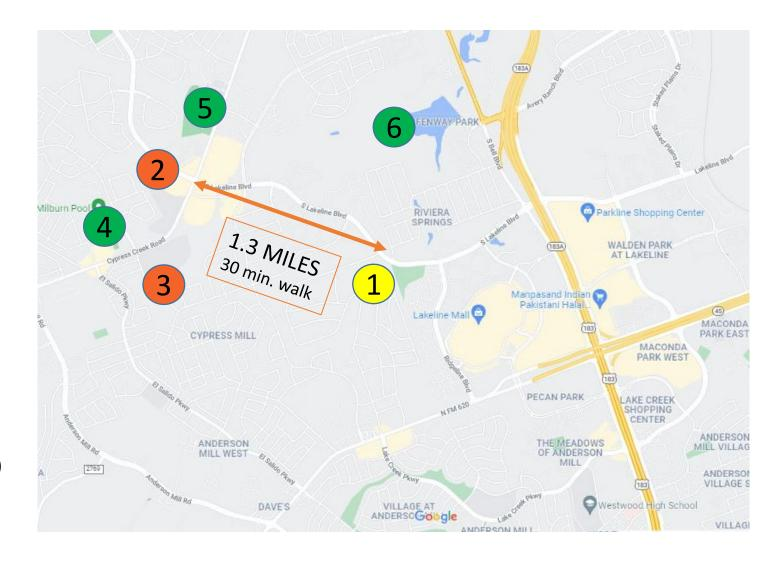






## **Project Location and Landmarks**

- 1 Ridgeline Neighborhood Park
- 2 Austin Community College Campus
- 3 Cedar Park Middle School
- 4 Milburn Park and Pool (Cedar Park)
- Cedar Park Youth Ball Fields
- 6 Lakeline Regional Park (Cedar Park)







## **History of the Parkland**

- Ridgeline Neighborhood Park is a City of Austin park, located in Williamson County, near Cedar Park city limits
- 10.45-acre park
- Acquired by the City of Austin in 1987 as part of parkland dedication.
- Previously named Lakeline Neighborhood Park, recently changed to reduce confusion with similar named places.
- Designated as a Neighborhood Park, due to size and adjacency to residential housing







## **Existing Conditions 1**

Existing drainage channel

Existing foot path

Existing wetland with 50' buffer



(PUE) Public Utility Easement or Drainage Easement



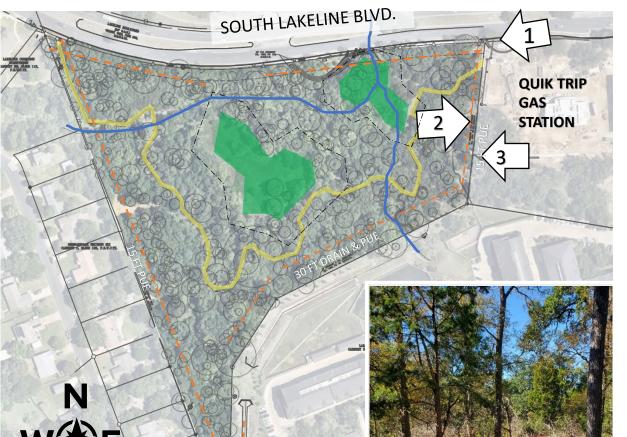






PHOTO 1 Sidewalk at corner of park. Sidewalk ends behind tree



PHOTO 2 View looking east from parkland property line 8







## **Existing Conditions 2**





PHOTO 1 Street Facing East



PHOTO 2 Street Facing West

## **Existing Conditions 3**

Existing drainage channel

Existing foot path

Existing wetland with 50' buffer



SOUTH LAKELINE BLVD.















PHOTO 2 Existing Wetland

#### Pause for Q&A from Chat

- 2 minutes to address questions for clarification
- Additional questions or comments that we don't get to now can be asked at the end of meeting or by emailing the project contact.



Existing Ridgeline Park trail, Summer 2021





## Park Types: Ridgeline "Neighborhood" Park

Classification	Size (acres)	Service Area	Access	Description	Features Mix
Metropolitan	201+	Citywide		neighborhood or in conjunctions with an elementary school or a	Compact Outdoor Athletics (if space is available), Trails, Picnic Areas, Gardens, Playscapes, Nature Play, Passive User Recreation
District	31-200	2 miles			
Neighborhood	2-30	½ to 1 mile (15-20 minute walk)			
Pocket	Under 2	1/4 mile			
Button	.25 or less	1/4 mile			

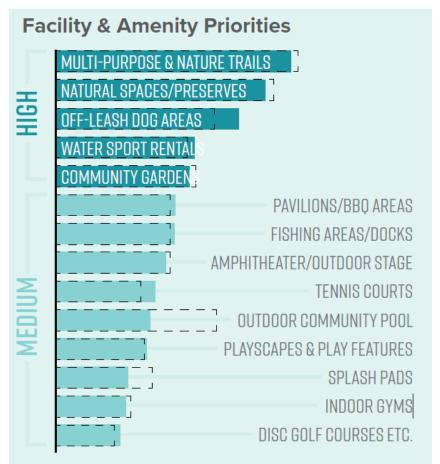
#### Additional Notes:

- Neighborhood parks do not typically include restrooms or parking lots.
- Due to site constraints and property access, a parking lot is not recommended for this project.





Our Parks, Our Future Long Range Plan North Area - Amenity Priorities



- Recommended program and amenities:
  - Multi-Purpose & Nature Trails
  - Natural Spaces / Preserves
- Other items like water sport rental, off leash areas and community gardens are unsuitable due to location, accessibility and potential environmental impacts to wetland areas.

Full PDF available at:

www.austintexas.gov/AustinFuture Parks







LONG RANGE PLAN

2020-2030

#### **Existing Vegetation and Constraints**

Existing drainage with 50' buffer

**Existing Foot Path** 



Existing wetland with 50' buffer



Heritage Size Native Tree 24"+



(PUE) Public Utility Easement or Drainage Easement





#### **Wetland Buffer Constraints**

 City of Austin code requires a 150 foot wetland buffer. This can be reduced to 50 feet with an administrative variance and mitigation measures.

#### **Drainage and Utility Easements**

 Construction related to amenities is not allowed within drainage or utility easements. Exceptions are sidewalk access or special circumstances.

#### **Tree Protection Measures**

 Native trees 24 inch in caliper and greater are protected to reduce damage to the roots and trunk. 12 ft minimum distance recommended from sidewalks and heavy construction. This may impact location of amenities and walkways.





#### **Design Considerations**

Existing drainage with 50' buffer



**Existing Foot Path** 

Existing wetland with 50' buffer



Heritage Size Native Tree 24"+



Current Park Access Points (size related to amount of use)





#### **Design Consideration**

- City Austin code requires construction of a public sidewalk along S. Lakeline Blvd.
- Provide increased visibility to proposed amenities for safety and user comfort.
- Clear brush and trim/remove trees as needed for access and safety.
- All proposed park features should be ADA compliant and have an accessible route to and from a Public right of way.
- Additional amenities may be developed in future phases as funding becomes available.





## **Project Timeline**

#### **Planning and Design**



#### **Permitting and Construction**





**Anticipated Park Opening – 2024** 

#### Pause for Q&A from Chat

- 2 minutes to address questions for clarification
- Additional questions or comments that we don't get to now can be asked at the end of meeting or by emailing the project contact.



Existing Ridgeline Park trail, Summer 2021





#### Now we want to get some feedback

# PollEv.com/austinparks512 or

Text AUSTINPARKS512 to 22333



#### **Community Preference Exercise**


#### **Introduction of Questions**

- What word would you use to describe the community and neighborhood around Ridgeline Park?
- How close do you live to the park?
- Have you visited/walked by Ridgeline/Lakeline Park? (Yes/No)
- Which direction will you most likely enter park from? (A or B)
- What amenities do you prefer for Ridgeline Park? (select 3)
- What activities do you prefer for Ridgeline Park? (select 3)
- What other ideas for amenities or activities could we explore?





What word would you use to describe the community around Ridgeline Park?







# Have you visited or walked by Ridgeline Park?

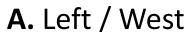






## Which direction will you most likely enter the park from?













When Questions are activated, respond at PollEv.com/austinparks512, or Text AUSTINPARKS512 to 22333 once to join

#### **Preferred Amenities**



A. Covered Pavilion



**B.** Permanent Trail Improvements





**D.** Gathering and Entry Area



**E.** Play areas



**F.** Nature Preserve/Environmental Education





When Questions are activated, respond at PollEv.com/austinparks512, or Text AUSTINPARKS512 to 22333 once to join

### **Preferred Activity Types**



**A.** Swing Sets



**D.** Group Work Out Equipment



**B.** Traditional Playground



**E.** Trail Workout / Circuit



**C.** Ropes and Climbing Play



F. Rock Climbing Wall





When Questions are activated, respond at PollEv.com/austinparks512, or Text AUSTINPARKS512 to 22333 once to join

## What other ideas for amenities or activities could we explore?



#### **Next Steps**

#### Share with others

 Can provide additional feedback and view a recording of tonight's meeting by visiting the Parks and Recreation Departments project webpage:

https://www.austintexas.gov/RidgelinePark

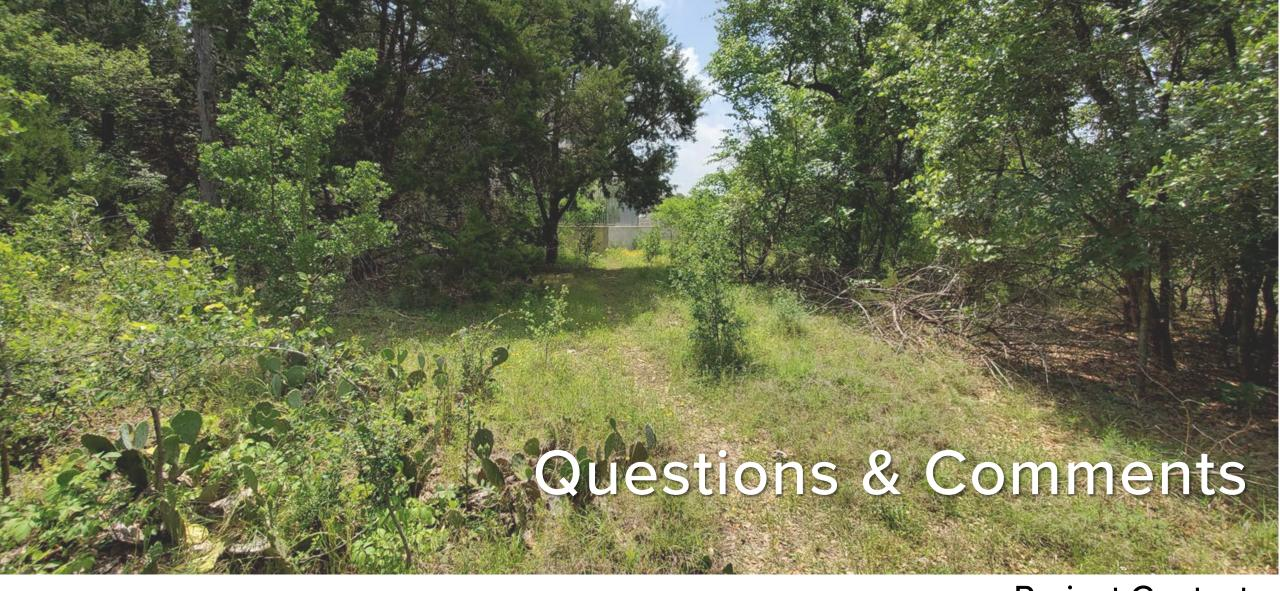
#### **Community Survey**

PublicInput.com/RidgelinePark (open now through January 31, 2022)

Community Meeting #2: Spring 2022









Project Contact James Wheeler, PLA james.wheeler@austintexas.gov