APPENDIX K COMMUNITY MEETING #5 JANUARY 24, 2015





AUSTIN CEMETERIES MASTER PLAN

Community Meeting #5 — Summary Report Steph McDougal, McDoux Preservation LLC January 26, 2015

The Austin Cemeteries Master Plan project (2014–2015) has produced a long-range planning document to help the City of Austin manage the preservation and future development of the five city-owned cemeteries: Austin Memorial Park Cemetery, Evergreen Cemetery, Oakwood Cemetery, Oakwood Cemetery, Annex, and Plummers Cemetery.

The public engagement portion of the project included five community meetings, to be held approximately every two months throughout the project period. At these meetings, members of the public received information about the project and were encouraged to provide input and feedback on various aspects of the Master Plan.

The fifth and final community meeting was held on Saturday, January 24, 2015, from 10:30 a.m. to 12:30 p.m. at the Austin Public Library Carver Branch at 1161 Angelina Street. Approximately 50 people attended the meeting, including Austin City Council Member Leslie Pool; Joe Petronis, aide to Council Member Don Zimmerman; and Beverly Wilson, aide to Council Member Ora Houston.

Project team members in attendance included:

- Kim McKnight, project coordinator, PARD Cultural Resources Specialist
- Mason Miller (AmaTerra Environmental, Inc.)
- Laura Knott (JMA/John Milner Associates, Inc.)
- Steph McDougal (McDoux Preservation LLC)

City staff members Gilbert Hernandez (cemeteries manager), Lara Schuman (PARD Urban Forestry), and Laura Esparza (Division Manager, PARD History, Art, and Nature) also were present.

After welcoming everyone and introducing the project team, city staff, and dignitaries, Kim McKnight explained the format of the meeting, which included an open-house session at the end for questions and comments. Steph McDougal then described the organization of the draft master plan document and gave a brief overview of the "Policy and Funding Recommendations" section. The majority of the meeting consisted of a presentation by Laura Knott, who discussed existing conditions and shared her recommendations for

general management guidelines (those common across all five cemeteries), as well as the conditions and recommendations for each cemetery.

At the end of the meeting, team members manned stations for each cemetery, where large-scale plans, illustrating the recommendations, were available for viewing. Participants were encouraged to share their opinions on the recommendations. Team members made notes of all verbal comments, and attendees also wrote their comments on post-it notes and large sheets of paper affixed to each table. Approximately 45 minutes were set aside for the open-house portion of the meeting.

The meeting then adjourned.

Community Comments/Questions

Comments are presented here in the order that the presentation and master plan present the cemeteries, from oldest to most recent.

Overall Comments/Questions

- Contemporary kiosks don't blend with these cemeteries. Design for each cemetery.
- Please replant trees that were removed at the same spots and of the same species.
 Water trees during time of insufficient rainfall. Mulch trees to as much as possible of the root zone but no more than 3 inches deep. Apply 1 inch of organic compost (not Dillo Dirt) on grass just below the blade if can't apply mulch.
- "One size fits all" benches do not work with historic cemeteries. Make the cemeteries furniture relate to the architecture. After all, outdoor furniture was invented for cemeteries!
- Cost of burial has skyrocketed and many families are scattering cremains in parks (salting arch. sites). Giving spaces for ceremonies and scattering brings families back to Austin city cemeteries. Support more family do-it-yourself burials.
- There has been too much talk, not enough "boots on the ground."
- City needs to put perpetual fund money into the cemeteries, not into the general fund.
- Need to mark each unknown grave with small marker after locating them (with ground penetrating radar or other means).
- Would like to get more information about how cemeteries should be irrigated and whether they are currently being irrigated sufficiently.

Oakwood Cemetery/Oakwood Cemetery Annex

- How would someone go about proving that they have the right to be buried in a family plot? (Gilbert Hernandez advised that the person would need to document their ancestry and family connections.)
- Street signs are desperately needed in Oakwood Cemetery.
- Improve the ditch.
- Shell mounds SAC members note that they may have photos of these graves showing previous condition, before damage took place.
- SAC members are cleaning graves with water and soft brushes. They suggested that

- the team might include before-and-after photos of the cleaning of the Townsend monument in the master plan report. Photos may be available on the SAC website or from Dale Flatt. They have also recently made some repairs to the McKinney marker.
- SAC founder Dale Flatt created a "cradle" for broken marker close to the wall behind the chapel. (He subsequently shared more information with the master plan team.)
- Wants City to replace all curbs at Oakwood Cemetery. Number one priority should be pipe ditch and plant on top. Doesn't want cedar trees.
- Phil Baum (chair of Congregation Beth Israel's cemetery committee) wanted to make sure that the recommendations for Oakwood generally also applied to the two Beth Israel sections.
- Would like to see a pavilion/shelter in or adjacent to a scatter garden in all cemeteries, if possible, for graveside services.
- Would like to know where benches can be located in Oakwood Cemetery.

Plummers Cemetery

- I am opposed to closing off the cemetery to vehicular traffic because the cemetery is large and the landscape is rolling; it would be a precarious, difficult walk for visitors to reach graves.
- I do not like the boulders. Why are there boulders here but fences everywhere else?
- Parking is needed along Springdale Road, along the bike path.
- Consider a driveway loop or, alternatively, two entrances on Springdale Road.
- Where is the plat information for this cemetery?
- If a remote sensing survey is conducted, have a permanent marker for each of the likely unmarked graves. Even if it is small, the local community would want to know where their predecessors are.
- Austin has actively tried to marginalize this community, so please do not forget about Plummers Cemetery.
- It was not a rural cemetery. It was the center of the community for east Austin.

Evergreen Cemetery

- If a garden area is added under the old oaks by the current entrance, please stay away from the critical root zone (a circle with a radioum of 1 ft per 1 inch of trunk diameter measured 4.5 feet from ground) to avoid soil compaction from people. Those oaks are doing well because very few people walk in that area. Mulch these trees to the edge of the canopy with no more than 3 inches of mulch and keep people away by not adding features or walks under these trees. Same for all very large trees, specially post oaks and live oaks. Thanks for caring for the trees!
- If there is going to be an entrance on Tillery, we need a sidewalk on that side of the street as well as speed bumps. Cars drive very fast through there and it's dangerous.
- Concerns about how funeral processions would be able to use the Tillery entrance and how that would affect traffic when processions are trying to turn onto Tillery from 12th Street.
- Important to keep the main entrance on 12th Street. If you add a gate or sign over an entrance, it should be at he 12th Street entrance because that is the historical entrance and the prominent families are buried there.

- It wasn't that long ago that 12th Street wasn't paved, because we (African Americans) didn't get services. This cemetery is important and we should get the same treatment as everybody else.
- Would like some way to scatter ashes over the creek, such as from a footbridge.
- It was not clear that the new restroom would be a proper facility and not just another portalet. Want the old restroom to be removed.
- Equity among the cemeteries is critical.

Austin Memorial Park Cemetery

- Street names should not be after specific people or families; instead, name streets after trees, plants, landforms, etc. (in other words, generic names).
- Have a concern about security at this entrance.
- I support public gathering spaces for memorial gatherings such as what is happening at Laguna Gloria and Mayfield.
- Concerned about wet, depressed area and footstones.
- Please be specific about use.
- Would like to see something about the hedges separating the Congregation Agudas Achim cemetery section from the rest of the cemetery, in regard to Jewish traditions.



Cemetery Master Plan Public Meeting #5 10:30 a.m.-12:30 p.m., January 24, 2015

Austin Public Library/Carver Branch 1161 Angelina Street Austin, TX 78702

AGENDA

Purpose of Meeting

To present the draft City of Austin Historic Cemeteries Master Plan, to receive your comments, and to gather your input.

Purpose of Feedback

Feedback will be reviewed and used to help guide revisions to the draft master plan.

10:30 – 10:40 a.m. Welcome and introductions (Kim McKnight)

10:40 – 11:00 a.m. Overview of the Master Plan document (Steph McDougal)

11:00 – 11:45 a.m. Highlights of the Master Plan (Laura Knott)

11:45 a.m. – 12:30 p.m. Opportunities to ask questions and provide feedback

For updated information about the master plan process,
Visit: http://www.austintexas.gov/department/cemetery-master-plan
Call Kim McKnight at (512) 974-9478 or email kim.mcknight@austintexas.gov
Email kim.mcknight@austintexas.gov



The City of Austin is committed to compliance with the Americans with Disabilities Act. Reasonable modifications and equal access to communications will be provided upon request.



Cemetery Master Plan
Public Meeting #5
10:30 a.m.-12:30 p.m., January 24, 2015

Austin Public Library/Carver Branch 1161 Angelina Street Austin, TX 78702

AGENDA

Purpose of Meeting

To present the draft City of Austin Historic Cemeteries Master Plan, to receive your comments, and to gather your input.

Purpose of Feedback

Feedback will be reviewed and used to help guide revisions to the draft master plan.

10:30 – 10:40 a.m. Welcome and introductions (Kim McKnight)

10:40 – 11:00 a.m. Overview of the Master Plan document (Steph McDougal)

11:00 – 11:45 a.m. Highlights of the Master Plan (Laura Knott)

11:45 a.m. – 12:30 p.m. Opportunities to ask questions and provide feedback

For updated information about the master plan process, Visit: http://www.austintexas.gov/department/cemetery-master-plan Call Kim McKnight at (512) 974-9478 or email kim.mcknight@austintexas.gov Email kim.mcknight@austintexas.gov





City of Austin

Cemetery Master Plan Community Meeting #5

Carver Branch, Austin Public Library 10:30 am-12:30 pm, January 24, 2015



Last Name	Email	Affiliation/Interest	Zip Code
alle (Calego)			78746
4 1			78750
Kirk			78704/02/2
Boul			, , , ,
Wilson			78721
Retronis			
Root			18757
KIHLBERG			7870/
KITTREDGE			78727
FIT.			
Stacey			78747
ADAMS			78722
Dallmeyer			18757
Schuman			78723
			78758
			78745
			7 \$750
			78727
JOHNSO N			78702
	Chulcolog) Blythe Kirk Brysh Wilson Root KittlBERG K-ITTREOGE Elany ADAMS Dallmeyer Schuman WOLFENDEN Bautch BELL REAT ETTAMA	Obulcolod Blathe Kithe Sound Reson's Root KitheBERG Bauch Bauch BELL KEAL	Chulcolod By the Kirk Bayet Wilson Restoni's Root KithBERG KITTREGEE WITTE Stacey ADAMS Dall meyer Schwan WOLFENDEN BELL TEAT GEATAM



City of Austin

Cemetery Master Plan Community Meeting #5

Carver Branch, Austin Public Library 10:30 am-12:30 pm, January 24, 2015



First Name	Last Name	Email	Affiliation/Interest	Zip Code
Bosh	Pickett			78702
Sally	Victor			78747
Arely	Alejandro			78791
Sisto	RAMINEZ			78703
Megan	Sperier			18704
Beverly	Wism			70701
eslie'	Pool			
Amy	Smith			0.4.0
ngelica	Noyola			18702
surtner	Webster			78681
2011a	Vely			78745
				_
1				
				-



City of Austin

Cemetery Master Plan Community Meeting #5

Carver Branch, Austin Public Library 10:30 am-12:30 pm, January 24, 2015



First Name	Last Name	Email	Affiliation/Interest	Zip Code
JESSIC A	MAY		***************************************	78705
Rene	RAMIREZ			28703
auva	Espanza			18739
Sridney	Buton			
atrick	Conter			78723
SILBON	Abrama e			
The port				
		•		
			11- C Var 1	
10120101				
-1				
www.				
		635		



Austin Cemetery Master Plan

Community Meeting #5 January 24, 2015



Agenda

- Welcome and introductions (Kim McKnight)
- Overview of the Master Plan document (Steph McDougal)
- Highlights of the Master Plan (Laura Knott)
- Breakout sessions to collect public feedback on individual cemetery plans





Process to Date

- Summer, 2013: 6 meetings to develop Scope of Work
- Fall, 2013: RFP issued
- March, 2014: Contract with AmaTerra Env. executed
- April 30, 2014: Community Mtg. #1, Carver Branch
- June 26, 2014: Community Mtg. #2, NW Rec. Center
- August 23, 2014: Community Mtg. #3, Ruiz Branch
- November 2, 2014: Community Mtg. #4, Zilker Bot. Garden
- January 24, 2015: Community Mtg. #5: Carver Branch



Process Going Forward

Please note that this is a tentative timeframe and subject to change

- January 23, 2015: Draft Master Plan Posted to Website
- January 24, 2015: Community Meeting #5, Carver Branch
- March 6, 2015: Deadline for first round of feedback; revisions made to final plan
- Mid-March, 2015: Post final draft for Boards, Commissions & Council
- April, 2015: Present final draft plan to Urban Forestry Board & Historic Landmark Commission
- May, 2015: Present final draft plan to Land Facilities & Program Committee, Parks and Rec Board, Planning Commission
- June, 2015: Present final draft plan to Austin City Council





The draft Master Plan

Part I: Introduction

- 1. Introduction
- 2. Natural, Historical, and Cultural Contexts



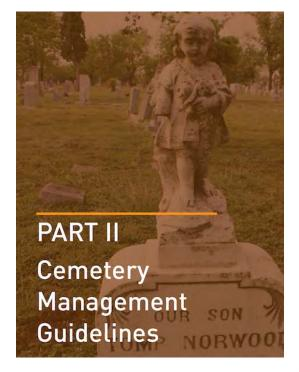




The draft Master Plan

Part II: Cemetery Management Guidelines

- 3. General Management Guidelines
- 4. Oakwood Cemetery
- 5. Oakwood Cemetery Annex
- 6. Plummers Cemetery
- 7. Evergreen Cemetery
- Austin Memorial Park Cemetery







The draft Master Plan

Part III: Policy and Funding Recommendations

- 9. Regulations and Laws
- 10. Cemetery Oversight
- 11. Emergency Preparedness
- 12. Historic Designations
- 13. Grave Ornamentation
- 14. Funding and Revenue
- 15. Partnerships and Programs







Rehabilitation

- •Document, document, document!
- •Repair before replace
- Replace in-kind
- •New work complements historic character
 - Differentiated from old
 - •Compatible in material, size, scale, proportion, and massing
 - •Subordinate to historic features

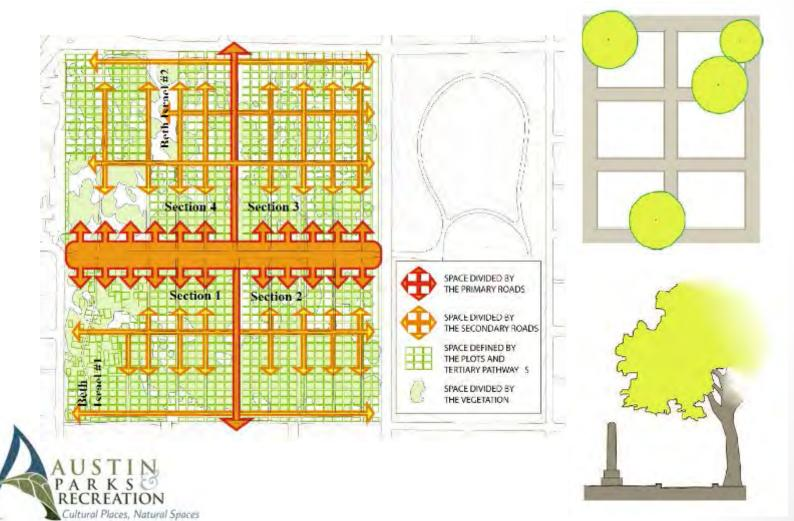









Spatial Organization and Circulation
























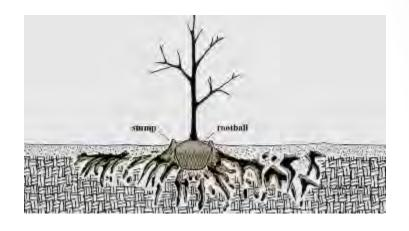






























Vegetation









the mix

HABITURF* is a mix of Bouteloua dactyloides (buffalograss), Bouteloua gracilis (blue grama), Hilaria belangeri (curly-mesquite), and others. It needs less mowing, watering and weeding and also replicates nature's shortgrass prairies. Although the species are different, these grasses have almost identically shaped leaves and color and produce a great-looking, even-textured, dense lawn for full sun or partial shade where the grass gets at least five hours of direct sunlight.



Bouthous graphs



Teles









Fences













650

Grave Markers, Plot Curbs, Plot Fencing—Level One













Grave Markers, Plot Curbs, Plot Fencing—Level Two















Grave Markers, Plot Curbs, Plot Fencing—Level Three











Site Furnishings







654






Site Furnishings

Cultural Places, Natural Spaces











Site Furnishings--Signs



















PKIOSK.2/3 Pedestrian Kiosk Static Info Single-Sided Stone Base



PKIOSK.2A/3A Pedestrian Kiosk Digital Info Double-Sided Stone Base



COMPASS.1 Pedestrian Sidewalk Compass





Site Furnishings--Kiosks

















PKIOSK.2/3 Pedestrian Kiosk Static Info Single-Sided Stone Base



PKIOSK.2A/3A Pedestrian Kiosk Digital Info Double-Sided Stone Base



COMPASS.1 Pedestrian Sidewalk Compass





Oakwood Cemetery

Cultural Places, Natural Spaces









658

Oakwood Cemetery Overall: Vegetation Conditions



ultural Places, Natural Spaces











Oakwood Cemetery Overall: Marker Conditions









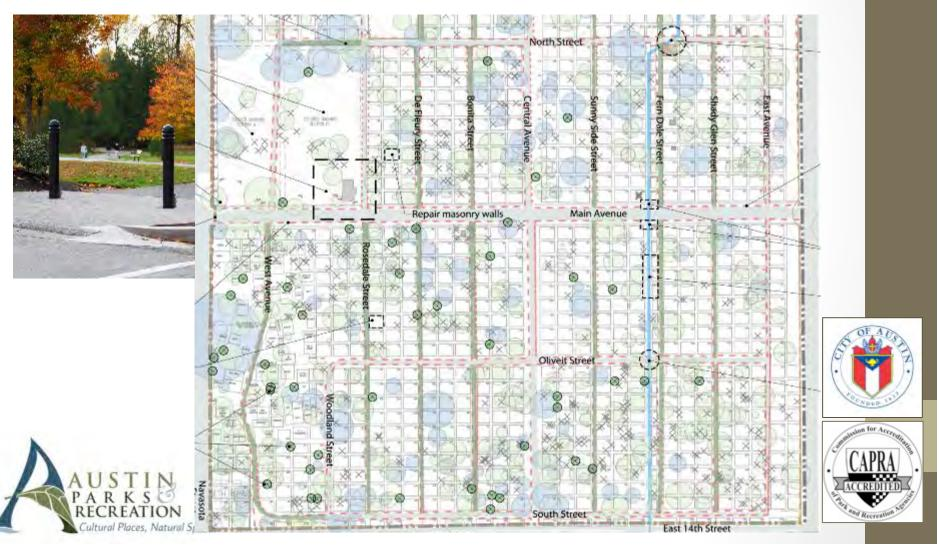








Oakwood Cemetery Overall: Marker Conditions



Oakwood Cemetery

Appearance















Oakwood Cemetery: Ditch















Oakwood Cemetery: Chapel







Oakwood Cemetery: Wayfinding and Interpretation









Oakwood Annex Cemetery











Oakwood Annex Cemetery: Appearance








Oakwood Annex Cemetery: Preservation and protection











Oakwood Annex Cemetery: Preservation and protection



















Oakwood Annex Cemetery: Visitor seating

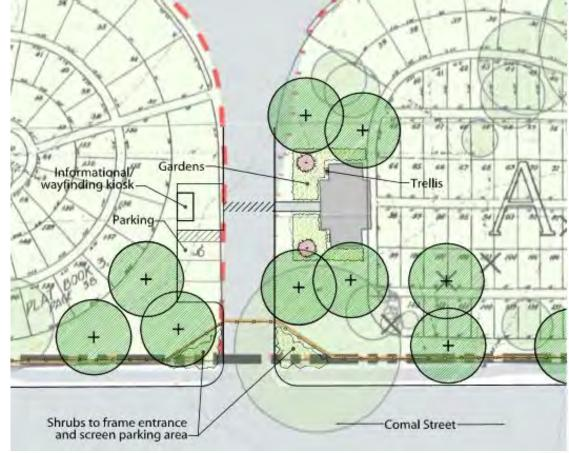






Oakwood Annex Cemetery: Appearance









Plummers Cemetery



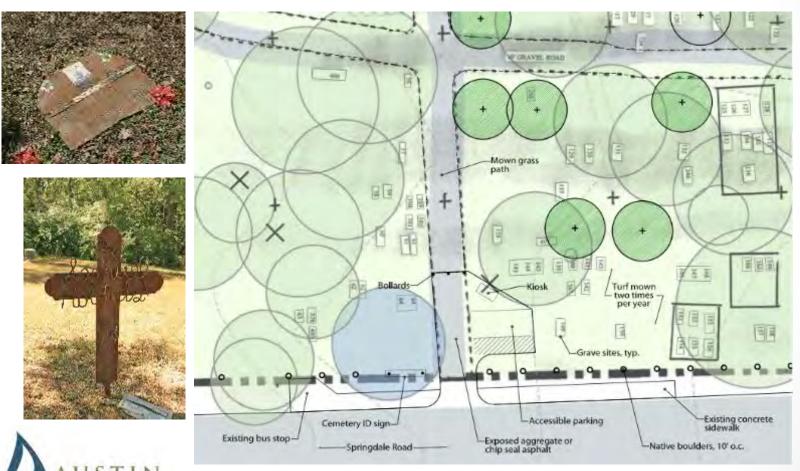


Plummers Cemetery: Vulnerability Allow dirt/gravel cemetery drive to revegetate and keep in mown grass performed in this area 000000 Native boulders, 10' o.c. see 20 scale detail-Native stone 1-2 - 20 above

Cultural Places, Natural Spaces

Plummers Cemetery: Access and interpretation

Cultural Places, Natural Spaces







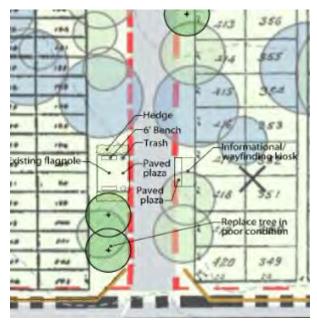
Evergreen Cemetery







Evergreen Cemetery: Appearance and Entrance


















Evergreen Cemetery: Appearance and Entrance







Evergreen Cemetery: Expansion




Austin Memorial Park Cemetery








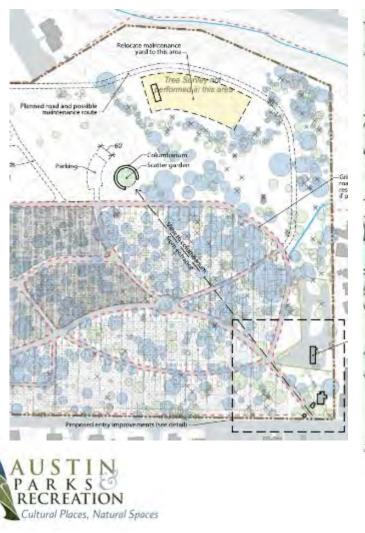
Austin Memorial Park Cemetery: Facilities

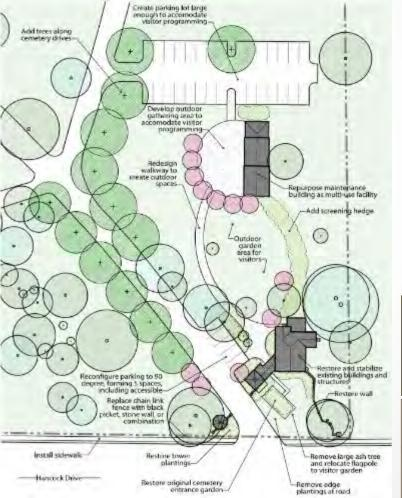




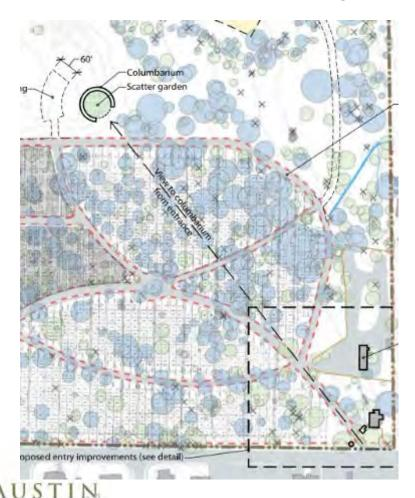


Austin Memorial Park Cemetery: Facilities





Austin Memorial Park Cemetery: Facilities



Cultural Places, Natural Spaces










Austin Memorial Park Cemetery: Entrance











Austin Memorial Park Cemetery: Boundary Fence









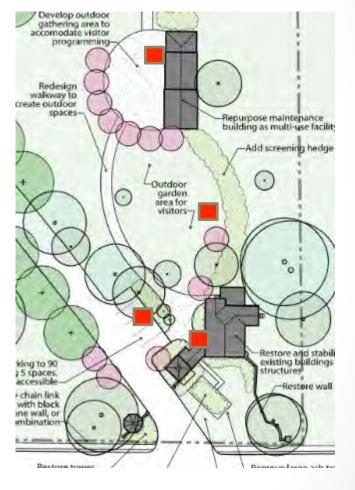





Austin Memorial Park Cemetery: Wayfinding and Interpretation













Austin Memorial Park Cemetery: Screening







Breakout Sessions



